

## European Spatial Data Research

December 2020

# EuroSDR Survey: Initiatives for Providing Data and Tools for Research and Education

Bénédicte Bucher, Markéta Potůčková, Joep Crompvoets

Survey Report

The present publication is the exclusive property of European Spatial Data Research

All rights of translation and reproduction are reserved on behalf of EuroSDR. Published by EuroSDR

#### EUROPEAN SPATIAL DATA RESEARCH

PRESIDENT 2020 – 2022:

Michael Hovenbitzer, Germany

VICE-PRESIDENT 2019 – 2021: Fabio Remondino, Italy

#### SECRETARY – GENERAL 2019 – 2023:

Joep Crompvoets, Belgium

#### DELEGATES BY MEMBER COUNTRY:

Austria: Wolfgang Gold, Gottfried Mandlburger **Belgium: Eric Bayers** Croatia: Ivan Landek, Željko Bačič Cyprus: Andreas Sokratous, Georgia Papathoma, Andreas Hadjiraftis, Dimitrios Skarlatos Denmark: Jesper Weng Haar, Tessa Anderson Estonia: Tambet Tiits, Artu Ellmann, Evelyn Uuemaa Finland: Juha Hyyppä, Juha Kareinen France: Bénédicte Bucher, Yannick Boucher Germany: Michael Hovenbitzer, Lars Bernard Ireland: Paul Kane, Audrey Martin Norway: Jon Arne Trollvik, Ivar Maalen-Johansen Poland: Adam Andrzejewski, Krzysztof Bakuła Slovenia: Dalibor Radovan, Peter Prešeren, Marjan Čeh Spain: Julián Delgado Hernández Sweden: Tobias Lindholm, Thomas Lithén, Heather Reese Switzerland: André Streilein, François Golay The Netherlands: Jantien Stoter, Martijn Rijsdijk United Kingdom: Sally Cooper, Claire Ellul

#### ASSOCIATE MEMBERS AND THEIR REPRESENTATIVES:

Esri: Nick Land Hexagon: Simon Musaeus Informatie Vlaanderen: Jo Van Valckenborgh nFrames: Konrad Wenzel Terratec: Leif Erik Blankenberg Vexcel: Michael Gruber 1Spatial: Dan Warner

#### COMMISSION CHAIRPERSONS:

Data Acquisition: Jon Mills, United Kingdom Modelling and Processing: Norbert Haala, Germany Updating and Integration: Martijn Rijsdijk, The Netherlands Information Usage: Bénédicte Bucher, France Business Models and Operation: Joep Crompvoets, Belgium Knowledge Transfer: Markéta Potůčková, Czech Republic

#### OFFICE OF PUBLICATIONS:

Bundesamt für Eich- und Vermessungswesen Publications Officer: Christine Ressl Austria Contact via EuroSDR secretariat

#### CONTACT DETAILS:

EuroSDR Secretariat KU Leuven Public Governance Institute Faculty of Social Sciences Parkstraat 45 bus 3609 3000 Leuven Belgium

Tel.: +32 16 37 98 10 Email: <u>eurosdr@kuleuven.be</u> Web: <u>www.eurosdr.net</u>

The official publications of EuroSDR are peer-reviewed.

Bucher B., Potůčková M., Crompvoets J.

"EuroSDR Survey: Initiatives for Providing Data and Tools for Research and Education"

Table of contents

Index	of Figures	б
1 II	NTRODUCTION	7
2 C	VERVIEW OF THE RESULTS OBTAINED TO THE SURVEY	8
2.1	Generalities	
3 D	DETAILED PRESENTATION OF RESULTS OBTAINED TO THE SURVEY	10
3.1	What and for whom	10
3.2	Partnerships on educational data and tools provision	17
3.3	Level of Adoption	17
3.4	Level of maturity/maintenance	17
3.5	Conclusions and perspective	17
Ackno	owledgement	
Refer	ences	
Anney	xe 1: Questions asked	

## EuroSDR SURVEY: INITIATIVES FOR PROVIDING DATA AND TOOLS FOR RESEARCH AND EDUCATION

With 8 figures

Bénédicte Bucher<sup>a</sup>, Markéta Potůčková<sup>b</sup>, Joep Crompvoets<sup>c</sup>

<sup>a</sup> IGN-France EuroSDR Commission 4 Information Usage benedicte.bucher@ign.fr

<sup>b</sup> Charles University, Prague EuroSDR Commission 6 Knowledge Transfer marketa.potuckova@natur.cuni.cz

<sup>c</sup> KU Leuven

EuroSDR Commission 5 Business Models and Operation joep.crompvoets@kuleuven.be

### **Index of Figures**

Figure 1:	Map of the initiatives depicted in the survey	8
Figure 2:	Homepage of Scoilnet Maps offering digital maps for Irish schools [3]	10
Figure 3:	Example from IGN France EDUGEO homepage devoted to visualisation of the	
	growth of urban sprawl (in French: étalement urbain) [9]	11
Figure 4:	Homepage of the SwissGeoLab, an educational tool for secondary and	
	high school students [10]	12
Figure 5:	IGN Spain - offer of e-learning courses for professionals in 2020 [15]	14
Figure 6:	OSI map data (left) converted into Minecraft block presentation (right) [25]	15
Figure 7:	IGN France web service for generation Minecraft datasets [26]	16
Figure 8:	Example of 1 x 1 m resolution Minecraft model of Gotland [28]	16

#### 1 INTRODUCTION

Geographical data and analysis are a key asset in different domains of education, from primary school to high education and life-long learning, and of research like geography, history, urbanism or environmental science, among others. Engaging with these user communities is part of the mission of many EuroSDR members. It is also a precious investment to improve data value and reusability. Firstly, the education community can give relevant feedback on the data usability from their pedagogical perspectives, scientific users can comment on quality documentation as they need to adopt a critical perspective on results obtained with data and students learn to use such complex data before they go into the work force where they may promote their usage. Second, all these users can help data providers investigate the design of new products to answer emerging needs.

Three commission chairs of EuroSDR (Commission 4 Information usage, Commission 5 Business models and operations and Commission 6 Knowledge transfer) launched a survey on the provision of data and tools for research and education purposes on 13th May 2019. The objective of the survey was to study existing initiatives in terms of practices and projects at EuroSDR organizations to provide data and tools to pupils, students, teachers, and scientists for research and/or education purposes.

A questionnaire was sent to all the delegates of EuroSDR who represent national mapping and cadastral agencies (NMCAs). The respondents were asked to describe their potential initiatives by using a standardized template format, which is in the Annexe 1 of this report. The respondents could describe as many initiatives as relevant for the provision of their data and tools. The deadline was set for 1st July 2019. The answers were compiled and reported in a first draft. As the answer rate was rather low, the draft report was circulated in Spring 2020 again. The first section of this report presents an overview of the results obtained from this survey and the next section presents them more in details using the same structure as the questions of the template.

#### 2 OVERVIEW OF THE RESULTS OBTAINED TO THE SURVEY

#### 2.1 Generalities

Responses from 14 organisations were received that depict altogether 32 initiatives mapped on figure 1.

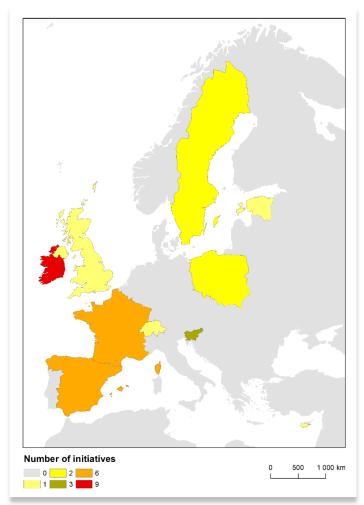


Figure 1: Map of the initiatives depicted in the survey.

We list hereafter the ten mapping agencies also to introduce their possible acronyms.

- Cyprus (Department of Lands and Surveys),
- Estonia (Estonian Land Board),
- France (National Institute of Geographic and Forest Information IGN France),
- Ireland (Ordnance Survey Ireland OSi),
- Poland (GUGiK),
- Slovenia (Surveying and Mapping Authority of the Republic of Slovenia),
- Spain (Spanish National Geographic Institute IGN Spain),
- Sweden (Lantmäteriet),
- Switzerland (Swiss Federal Office of Topography Swisstopo),
- and United Kingdom (Ordnance Survey UK OSGB).

In addition, other organisations also responded:

- Marine Institute Ireland,
- Geological Survey Ireland,
- Irish Fisheries Board,
- the Warsaw University of Technology

The kind of resources mentioned are mainly data distributed under a specific licence or through a specific portal. They also include tools to process the data, sensors and specific clients (viewers, story maps editors). There are also teaching material in the specific domains of competence of the agencies which range from multimedia documents to animation and a Geolab truck. The portals or platforms dedicated to education are also used by the education actors to produce and share specific materials in their domains. Apart from specific licences for research, the engagement with research is mainly done through collaborative projects or PhD.

Explicitly mentioned domains are: geography, seismology, volcanology, astronomy, economics, mathematics, physics, computer science, remote sensing, photogrammetry, cartography.

Engaging people is an important aspect in education and the notion of games is often mentioned: the generation of Minecraft data out of topographic databases, the publication of geogames on agencies portals and the organisation of escape games on geographic information science.

Last, most organisation operate an open geodata portal for the general public, which can be used by the education and research community.

#### 3 DETAILED PRESENTATION OF RESULTS OBTAINED TO THE SURVEY

#### 3.1 What and for whom

A diverse range of data and tools for research and/or education purposes are provided. Hereunder, an overview (with examples) is provided.

Open geodata portals for general public (and therefore available for use in education and/or research)

- electronic library of geographic and descriptive information on all real estate in Cyprus [1]
- geoportal of the Estonian Land Board [2]

# Specific data portfolio and teaching materials for education on Primary, Secondary and University Level (and research)

• OSi: provides a specific dataset (Large scale data, Archived imagery older than 3 years, Discovery data, Boundary data, Historic mapping, Small scale data, Web services) at no costs based on the National Mapping Agreement for primary, secondary and university level of education; through a Map Viewer the system allows access to approximately 450 datasets from across the public sector under a range of headings such as Agriculture, Environment, Planning and Development, Geology, Health [3]. Figure 2 shows a section of the homepage of Scoilnet Maps – a website offering a wide range of maps for Irish schools.

Scoilnet maps Web Mapping for Irish Schools
Home About Teachers' Zone $ eta$ Support News Contact
Welcome to Scoilnet Maps — the web mapping website for Irish schools. Here you will find detailed Ordnance Survey Ireland maps for Ireland as well as a range of world maps. We've also included additional links to maps featuring curriculum-relevant GIS data.
Construction of the Republic of Ireland, Viewable in all schools on the Schools Broadband Network. Log-In required from non-school locations. Legend for Discovery Maps (PDF) Legend for Historic Maps (PDF) New style Discovery Legend (PDF)
World Maps           Flash version (original)         Tablet/IPad version (beta)           Global street maps, aerial photography and topographical mapping (courtesy of esri inc). Viewable from all locations. No log-in required.
Atlantic Seabed Mapping           The INtegrated Mapping FOr the Sustainable Development of Ireland's MArine Resource (INFOMAR) programme has created a range of integrated mapping products of the physical, chemical and biological features of the seabed in the near-shore area around Ireland. More on the initiative.
Census Mapping by AIRO The All-Island Research Observatory (AIRO) at NUI Maynoth have worked with us to produce an interactive Census Mapping module for schools. It displays a wide range of census data from 1996 to 2011 for counties and regions. Associated lesson plans for Leaving Certificate Geography are available in the Teachers' Zone.

Figure 2: Homepage of Scoilnet Maps offering digital maps for Irish schools [3].

- Irish Marine Institute: Real Map of Ireland (developed lesson plans for primary school teachers to use 'the real map' in the classroom as a handy learning tool) [4]
- IGN Spain: Educational materials for training in the field of geography, cartography, photogrammetry, remote sensing, seismology, volcanology and astronomy. The materials are composed of documents, conferences, digital maps, videos, multimedia applications, social media, smart phones applications. All the content is in Spanish, free and available on the internet. [5]
- OSGB: 21 products covering both Great Britain and Northern Ireland are in the portfolio under the Educational Services Provider Contract (ESPC). Under the ESPC the sole permitted purpose is teaching and research and the licensing arrangement ensures that data is free at the point of use. Different services are available from OSGB partners to reflect user abilities and needs, i.e. schools and colleges can access simple browser-based mapping which include essential cartography and analysis tools while advanced college and university users can access more complex browser-based applications as well as data download facilities. [6], [7]
- IGN France: Geocube at School is a project that provide teachers with a toolkit to install a hub of sensors together with their pupils at the school, to load the data into a global platform hosting measures from all Geocubes and to use data from this platform. The associated online map service aims at providing different tools and resources: map, graphs, data processing tools with the Python interface (in French). [8]
- IGN France: On-line service EDUGEO for teachers and students provides different tools and resources (a wide variety of maps) to draw different thematic maps (historic, economic, statistics or story maps...), work on them, and register them for class exercise (in French) [9]. Example of a webpage introducing a dataset focused on visualisation of the growth of urban sprawl on a typical city, shown in Figure 3.

POUR QUOI FAIRE ? Cas concret : Visualisez l'étalement urbain Une approche qui optimise l'acquisition du savoir	(Meyzieu, banlieue de Lyon)
concentré.	nune rurale aux marges de la ville. L'essentiel du territoire communal est à vocation agricole, le bâti est assez e à l'outil en ligne en ligne permet de tracer rapidement la zone bâtie en 1947. De nombreux outils de dessins sont disponibles. Comparez avec la carte actuelle La commune a connu une forte explosion démographique dans les années 1970. À l'aide de la carte actuelle, on visualise ainsi cet étalement spatial. Et aviez-vous aussi remarqué que le «x» final de Meyzieu à disparu ?


Figure 3: Example from IGN France EDUGEO homepage devoted to visualisation of the growth of urban sprawl (in French: étalement urbain) [9]

- Swisstopo: Specific teaching materials are prepared for three education levels:
  - For the primary level: materials to help pupils to learn about different types of geodata, to learn how to read maps and aerial photos and how to use them, to learn the history of Swiss landscape using historical geodata.
  - For the secondary level and high school: a mobile laboratory called SwissGeoLab aiming to bring the world of geomatics closer to pupils and interested citizens through experimental teaching methods, experimental techniques for measuring, analysing and depicting the landscape and showing the connection between geomatics and traditional areas such as geography, history, mathematics, physics, computer science and the map applications. There are also collaborations on master thesis as well as data-contract with universities and teachers for research. [10]

Note that SwissGeoLab material is also used to inform general public about the challenges posed by new technologies and ways of thinking in the profession of geomatics specialists, see Figure 4.

### SwissGeoLab

SwissGeoLab is an educational laboratory that aims to give a glimpse of the world of geomatics. It is primarily intended for secondary and high school students and travels around Switzerland from one interested school to another.



The "Sand box and contours" experiment

What is geomatics? How is it linked to geography, physics, computer science or the maps we use to orient ourselves? The mobile Swiss geomatics lab, SwissGeoLab, answers these questions in an entertaining manner through practical experiments, which are designed primarily for secondary and high school students. These experiments are grouped according to the following 6 themes:

- Orientation in space
- Sandbox
- Going back in time
- 3D portrait
- Grandfather's camera
- Geolocalisation

Figure 4: Homepage of the SwissGeoLab, an educational tool for secondary and high school students [10].

- Slovenia: E-content, web cartography and geo-multimedia for education of geography and history are prepared for primary and secondary schools in Slovenia.
- Lantmäteriet: Geoskolan is a digital teaching support for teachers and students in primary schools (age 6 to 15) and secondary schools (age 16 to 19).
- Geoskolan contains lesson ideas, a teacher manual and a map application/viewer with geodata (viewing services) from several public authorities, e.g. demography, groundwater, bedrock, wells, topographic maps, orthophotos, elevation data, protected areas, relic of the past and ancient monument, production and industrial facilities. Lesson ideas in Geoskolan have been

developed based on the knowledge requirements in the syllabuses. Geoskolan is free to use and available on the internet. [11]

- By signing a license agreement schools in different levels can access geodata free of charge from Lantmäteriet and the Geological Survey of Sweden (SGU) for use in the category of use called "Research, Education and Cultural Activities". Researchers and students can access geodata through a download service. The download service is connected to SUNET, Swedish University computer Network and use a identify federation called SWAMID, Swedish Academic Identity Federation. SWAMID includes most universities, university colleges, research institutions and government agencies that are related to Swedish research and educational sector. Culture institutions contacts Lantmäteriet or SGU to order and access geodata. [12], [13]
- Warsaw University of Technology: CENAGIS the "Centre for Scientific Geospatial Analyses and Satellite Computations – is an advanced IT infrastructure (cyber-infrastructure) allowing for implementation of geospatial analyses (such as spatial big data with data mining functionality) and satellite computations. Spatial analyses of large areas, such as the entire country, regions, opens new opportunities to perform new types of research works. The basic idea of performed, scientific geospatial analyses is the development of new models and data analysis algorithms to be used by different industries, services and operations performed by public institutions. CENAGIS consists of the scientific repository of geospatial data of Poland, computational centre, and virtual research laboratories with access to open, vector and raster spatial data, for the entire Poland. As a result of cooperation with partners, access to satellite imageries of the European Space Agency (ESA) is ensured. CENAGIS provides the convenient remote access to big sets of spatial data (with the structures developed especially for scientific purposes), as well as an analytical platform dedicated for scientific analyses will be ensured. The Centre is open for cooperation in the field of many kind of geospatial resources, which are being developed in Poland (such as geodetic, road, railway, forest, geological, agricultural, meteorological, planning, architectural, environmental protection, defence data) in order to their common processing, analysing and harmonisation. [14]

#### Professional training

- IGN Spain: e-learning courses on GIS, Cartography, SDI, Remote sensing etc. (small fee, in Spanish) [15]
- Copernicus user uptake (mentioned by IGN Spain but runs internationally) [16]
- IGN Spain: providing scholarships and 1 to 3 years job after finishing university for preparing new professionals on spatial data.
- IGN France: E-learning courses about geomatics technologies (in French only) [17]
- GUGiK Poland: stationary and e-learning free courses focusing on spatial datasets and functionalities available on national geoportal. Planning training activities and e-learning for public administration on GIS, SDI and geoportal.gov.pl (in Polish only) co-financed from EU funds. [18]

Cursos en	n linea				
2020	×1				
The state	1 Provide	The As			
					Inscripción:
Curso	Ficha	Temario	Prácticas	Fechas	9 de marzo
Teledetección, Fotogrametría, LIDAR y	0		SNAP - E-Foto -	20 de abril -	0
Ocupación del suelo	•	•	GlobalMapper <mark>-</mark> QGIS	29 de mayo	•
Sistemas de Información Geográfica (Básico)				20 de abril -	
	0		ArcGIS 10.6.1 o QGIS 3.6	29 de mayo	0
Sistemas de Información Geográfica		-	ArcGIS Pro	20 de abril -	
(Avanzado)	•		10000110	<i>29 de mayo</i>	0
Infraestructuras de Datos Espaciales y	0		GeoServer y QGIS		0
Datos Abiertos	<u> </u>		debserver y gels		<u> </u>
	-	-	ArcGIS 10.6	-	

Figure 5: IGN Spain - offer of e-learning courses for professionals in 2020 [15].

#### Support to teachers

Geological Survey & ESRI Ireland: collaboration with Junior Cycle Teachers (JCT) Geography to assist teachers with the teaching Geo-literacy skills in the Irish National Curriculum. JCT Geography is a group of teachers with the responsibility to introduce the new Geography specification for Junior Cycle (ages 12 – 15 approx.). The programme has a three (academic) year plan 2018 - 2021 with goals of i) Continuing Professional Development (CPD) days with a focus on using GSI data and maps from our website in the teaching of Geography and to encourage students to use it for their Classroom Based Assessment "My Geography", ii) Curriculum resource development, iii) Field trip resource development.

#### Project/theme/research-oriented dataset for general public

- The BlueFish Project: The Ireland Wales Territorial Co-operation project for the Irish and Celtic Sea, focus on climate change, cross border collaboration and community engagement. [19]
- Irish Marine Institute: Ireland's Marine Atlas (viewer), Seabed Mapping (Interactive Maps, Downloadable Maps, charts, shipwreck imagery, Google Earth KML files, survey and research reports, Story Maps, Real Map of Ireland), Shellfish Data Survey (latest shellfish safety data for harvesting and production maps are based on defined production areas and results analysed by the Marine Institute), Fisheries Resources Map (viewer and data download

for sea fisheries species data of the Irish Groundfish Survey and Biological Sampling Survey). [20]

#### Specific services for education

• OSi: hosting a viewer for the National Council Special Education (NCSE); the viewer is used to access details about schools all over the country; it contains information about schools with special classes; it has a search function for teachers and NCSE staff as well as the public allowing a search by School Roll Number. [21]

#### Promoting mapping and geographical knowledge

- OSi: supporting the Science and Technology in Action activity that annually produce a set of industry-led lessons, designed to support the teaching of science and related subjects in second level schools. In 2019 OSi sponsored a worksheet "Ireland's Sustainable Development the impact of maps". [22]
- OSi sponsored Hecatlons (scheduled from 2020): the goal is to promote the use of OSi data within a linked data environment for research in GIS and related fields by professionals, academics and those at the leading edge of the GIS industry; it will be open to all (students, professionals, academics etc.).

#### Other activities for public rising awareness of geography/geosciences

- IGN Spain: Expositions on geoscience and observational instruments
- IGN France: Visit of the showroom for young public and professionals, exhibitions in partnership with the château de Versailles, information meetings for general public, hackathons, challenges. Escape Game "Enquête de sciences" 3 different games to understand geographic information sciences (designed in collaboration with researchers and school).
- Digital encyclopaedia of natural and cultural heritage of Slovenia. [23]

#### Support of people with special needs

• Slovenia: Library for the blind and partially sighted users, equipped with tactile maps and graphics [24]

#### Data support for (geographic) games

• OSi: provides their Prime2 data in a format, which can be read into Minecraft [25], see Figure 5.



Figure 6: OSI map data (left) converted into Minecraft block presentation (right) [25].

- IGN Spain: geogames on their educational portal [5]
- IGN France: On-line service named Minecraft@ on Demand that is designed to provide Minecraft maps from the geographic data of IGN production. This free web service (see Figure 7) enables the user to select the centre of the map and to get a Minecraft world (between 0,5 km and 5km long and 0,5 km to 5km wide, at the scale between 1:1 and 2:1. The player can easily input this map into Minecraft. [26]

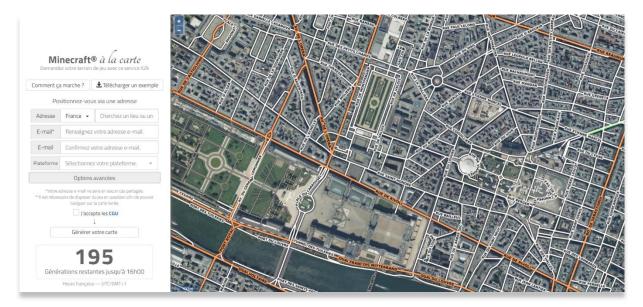


Figure 7: IGN France web service for generation Minecraft datasets[26].

- IGN France: in development a gaming module based on Minetest (free version of Minecraft) will provide tools to simulate natural risks (floods, rising oceans, eruptions, avalanches, ...) based on geographic data which are provided by the free service Minecraft@ on demand. [27]
- Lantmäteriet: provides open data, in the form of maps for Minecraft covering all 290 municipalities in Sweden. The Minecraft maps are based on Lantmäteriet's national maps and elevation data. The virtual maps include, for example, details of watercourses, lakes, place names, roads, railways, land and forest. The maps also include a teleportation feature to make it easier to find player's city and its neighborhood. The files with the maps can be downloaded in resolution 8 x 8 meters per block; the areas of Gotland (see example in Figure 8), Gävle, Kiruna and Östergötland can be downloaded in the high-resolution of 1x1 meter per block. [28]



Figure 8: Example of 1 x 1 m resolution Minecraft model of Gotland [28].

#### 3.2 Partnerships on educational data and tools provision

The design and provision of such resources is usually grounded on partnerships between NMCAs and other organisations. These are: Ministry of Education, Universities, schools, industry (e.g. ESRI, Hexagon), NMCAs partners e.g. government bodies/departments, national Geological Surveys, European Space Agency.

#### 3.3 Level of Adoption

If mentioned, then level of adoption is usually quoted as very good. Interesting are numbers provided by

- OSGB:
  - Approximate institution subscriptions (individual user numbers):
  - $\circ$  Schools 2,710
  - o Colleges 190
  - Universities 120 (annual peak of c. 70,000 active users)
- Minecraft@ on Demand:
  - Available for 3 years, 51 000 maps delivered (50 maps each day)
- eLearning IGN Spain
  - Over 600 students per year
- Lantmäteriet Sweden, Minecraft
  - 28 000 downloads since the start in 2015

#### 3.4 Level of maturity/maintenance

Most of the activities are either regularly updated or new projects under development. Only about 10% activities do not have any funding for maintenance or are time limited.

#### 3.5 Conclusions and perspective

10 different groups of activities supporting education and research were recognised. The target groups cover a wide range from pupils at the age of 5 years to university students, professionals as well as general public. The aims are to teach and improve the geo-literacy, to follow the research and development in geosciences but also to promote the field towards the public. Important part is to foster the fields which are based on geographical data like urbanism and but also to support the access and use of complex data (including geographical data) like climate studies for example. The resources mentioned have updated to online services and applications which support maps downloading, data processing and map making, and also to e-learning courses for professionals on different level of experience. Interesting phenomenon is opening for games adopting real geographical data to virtual environments. Provided learning materials are usually locally oriented regarding the geographical location as well as the language but some steps towards international audience have been made (e.g. e-learning courses or information on the national geoportals in English). Datasets for school and university education are either open or free of charge under a specific licence agreement (e.g. Ireland, UK, Switzerland).

Perspectives can be drawn from this survey for a EuroSDR roadmap on that topic:

- Sharing feedbacks on geodata usability for specific applications in these fields. This could be done thanks to a common questionnaire circulated among users involved in these projects.
- Sharing specific tools used or developed for these projects and enhancing the inter-comparison of these tools and their reusage.
- Identifying new resources that could be achieved through a collaboration between European NMCAs on that topic.

With respect to the last item, there are possible connections with existing EuroSDR groups like the following:

- Eduserv: to provide an Eduserv course on all these resources, on how to access and apply them, to understand data characteristics and to know where to get information about data characteristics (metadata).
- 3D Group: to promote and accompany the usage of 3D.
- Historical data: to promote and accompany the usage of NMCAs archives.
- Infolab: to support knowledge exchange related to the usage of geodata.
- Linked Data: to establish links between national data set portals, to support data discovery and reusage.
- VGI: to support pupils editing data or contributing to scientific data.

#### Acknowledgement

The authors warmly thank all the contributors to the survey and the reviewers, Heather Reese from Lund University and Julián Hernández Delgado from IGN-Spain, for their constructive comments on a first draft.

#### References

- [1] Portal of Department of Lands and Surveys, Cyprus <u>http://portal.dls.moi.gov.cy</u>
- [2] geoportal of the Estonian Land Board <u>https://geoportaal.maaamet.ee/eng/Ordering-Data/Open-Data-for-download-p524.html</u>
- [3] OSi
  - National Mapping Agreement <u>https://www.osi.ie/services/national-mapping-agreement/</u>
  - Web mapping for Irish Schools <u>https://maps.scoilnet.ie/</u>
- [4] Irish Marine Institute, The Real map of Ireland <u>https://www.marine.ie/Home/site-area/irelands-marine-resource/real-map-ireland</u>
- [5] IGN Spain, Educational resources <u>https://www.ign.es/web/ign/portal/recursos-educativos</u>
- [6] OSGB licencing agreement in education and research https://www.ordnancesurvey.co.uk/business-government/licensing-agreements/educationresearch
- [7] OSGB Digimap <u>https://www.ordnancesurvey.co.uk/education/teachers/digimap-for-</u> schools.html

- [8] IGN France Geocube <u>www.geobservatory.com/</u>
- [9] IGN France Edugeo https://www.edugeo.fr/
- [10] Swisstopo educational tools

Teaching material for Primary School (7 – 13 years)

- School lesson: "Karten lesen", in german and french online: <u>https://www.kiknet-swisstopo.org/deutsch/karten-lesen</u>
- Teaching material "Das Geheimnis der Steine": in german, italian and french online: https://www.kiknet-swisstopo.org/deutsch/geheimnis-der-steine
- Website/teaching material: <u>www.schatz-karte.ch</u>
- www.geo.admin.ch/edu (KOGIS) und www.schoolmaps.ch

SwissGeoLab for secundary and high school students (13-15 years)

<u>https://www.swisstopo.admin.ch/en/services/offer-for-schools/cycle-1/SwissGeoLab.html</u>

Collaboration with Master students

- <u>https://www.swisstopo.admin.ch/en/swisstopo/training/swisstopo-edu.html</u>
- [11] Geoskolan www.geoskolan.se, map application karta.geoskolan.se
- [12] Lantmäteriet's data for research and education https://www.geodata.se/anvanda/forskning-utbildning-och-kulturverksamheter/
- [13] Swedish geoportal https://www.geodata.se/geodataportalen/
- [14] Warsaw University of Techology CENAGIS https://www.cenagis.pw.edu.pl/cenagis\_eng
- [15] IGN Spain e-learning courses https://cursos.ign.es/
- [16] Copernicus the European Union's Earth Observation Programme https://www.copernicus.eu/en
- [17] IGN France e-learning courses http://cours-fad-public.ensg.eu
- [18] Head Office of Geodesy and Cartography of Poland (GUGIK) https://mapy.geoportal.gov.pl/
- [19] The BlueFish Project https://irelandwales.eu/projects/bluefish
- [20] Educational and research resources of the Irish Marine Institute
  - Ireland's Marine Atlas <u>https://www.marine.ie/Home/site-area/data-services/interactive-maps/irelands-marine-atlas</u>
  - Seabed Mapping <u>https://www.infomar.ie/maps</u>
  - Shellfish Safety Data <u>https://www.marine.ie/Home/site-area/data-services/interactive-maps/select-habs-search-page?language=en</u>
  - Fisheries resource maps <u>https://www.marine.ie/Home/site-area/data-services/interactive-maps/fisheries-resource-maps</u>
  - Digital Ocean http://www.digitalocean.ie/
- [21] OSi viewer for the National Council Special Education (NCSE) https://osi.maps.arcgis.com/apps/MapSeries/index.html?appid=acf128d5d4d94f5bbc04ee91013 9268c

- [22] OSi Science and Technology in Action <u>https://www.osi.ie/wp-</u> content/uploads/2019/01/A4\_OSi-Lesson\_14th-Edition.pdf
- [23] Digital encyclopedia of natural and cultural heritage of Slovenia http://www.dedi.si/
- [24] Slovenian Library for the blind and partially sighted users, equipped with tactile maps and graphics <u>http://www.kss-ess.si/en/</u>
- [25] Creating Ireland in Minecraft https://www.osi.ie/creating-ireland-in-minecraft/
- [26] IGN France Minecraft www.ign.fr/minecraft
- [27] IGN France Minetest https://www.minetest.net/
- [28] Lantmäteriet Sweden Minecraft https://www.lantmateriet.se/minecraft

#### Annexe 1: Questions asked

The delegates received the following template to describe their initiatives.

#### DESCRIPTION OF EACH INITIATIVE

What? (provide a short description of your initiative)

E.g.: license, datasets, maps, digital platform to share pedagogic projects, sensors for teachers and pupils, minecraft services, escape games to learn to use data, ...

Target Group? (describe associated user communities including their level of expertise)

Partnership? (incl. your organization, please describe how associated partnerships are arranged)

Level of adoption? (describe the level of adoption of the relevant data and tools by the target group)

**Level of maturity/maintenance?** (present the level of implementation maturity of your initiative including maintenance aspects)

Perspectives? (future developments)

Url, references? - add relevant reference materials related to the data and/or tools of your initiative